

Management's Discussion and Analysis ("MD&A") for the Six Months Ended May 31, 2022

The following information, prepared as of August 2, 2022, should be read in conjunction with the unaudited condensed interim consolidated financial statements of Search Minerals Inc. (the "Company" or "Search") for the six months ended May 31, 2022, together with the audited consolidated financial statements of the Company for the year ended November 30, 2021 and the accompanying Management's Discussion and Analysis (the "MD&A") for that fiscal year. The referenced unaudited condensed interim consolidated financial statements have been prepared in accordance with International Financial Reporting Standards ("IFRS"). All amounts are expressed in Canadian dollars unless otherwise indicated.

FORWARD-LOOKING STATEMENTS

Forward-looking statements look into the future and provide an opinion as to the effect of certain events and trends on the business. Forward-looking statements may include words such as "plans", "intends", "anticipates", "should", "estimates", "expects", "believes", "indicates", "suggests" and similar expressions.

This MD&A contains forward-looking statements. These forward-looking statements are based on current expectations and various estimates, factors and assumptions and involve known and unknown risks, uncertainties and other factors. Information concerning mineral resource estimates and the interpretation of drill results may also be considered a forward-looking statement, as such information constitutes a prediction of what mineralization might be found to be present if and when a project is actually developed.

It is important to note the following:

- Unless otherwise indicated, forward-looking statements in this MD&A describe the Company's expectations as of August 2, 2022.
- Readers are cautioned not to place undue reliance on these statements as the Company's actual results, performance or achievements may differ materially from any future results, performance or achievements expressed or implied by such forward-looking statements if known or unknown risks, uncertainties or other factors affect the Company's business, or if the Company's estimates or assumptions prove inaccurate. Therefore, the Company cannot provide any assurance that forward-looking statements will materialize. Factors that could cause results or events to differ materially from current expectations expressed or implied by the forward-looking statements include, but are not limited to, possible variations in mineral resources, labour disputes, operating or capital costs; availability of sufficient financing to fund planned or further required work in a timely manner and on acceptable terms; failure of equipment or processes to operate as anticipated; and political, regulatory, environmental and other risks of the mining industry.
- Subject to applicable laws, the Company assumes no obligation to update or revise any forward-looking statement, whether as a result of new information, future events or any other reason.
- The preliminary economic assessment includes inferred mineral resources that are considered too speculative geologically to have the economic considerations applied to them to enable them to be categorized as mineral reserves and there is no certainty that the preliminary economic assessment will be realized. Mineral resources that are not mineral reserves do not have a demonstrated economic viability.

For a description of material factors that could cause the Company's actual results to differ materially from the forward-looking statements in this MD&A, please see "Risks and Uncertainties."

DESCRIPTION OF BUSINESS

Search Minerals Inc. ("Search") was incorporated on June 7, 2006, under the *Business Corporations Act* of British Columbia and the Company is trading on the TSX Venture Exchange ("TSX-V") under the symbol "SMY.V." On July 7, 2021, Search commenced trading on the OTCQB® Venture Market (the "OTCQB") in the United States operated by the OTC Markets Group Inc. under the stock symbol "SHCMF".

Search is focused on creating value through finding and developing Critical Rare Earth Element ("CREE") mineral assets in south-east and central Labrador, Canada. Critical Rare Earth Elements, such as: neodymium, praseodymium, terbium, dysprosium, lanthanum, zirconium, and hafnium (Nd, Pr, Tb, Dy, La, Zr, and Hf, respectively) are strategic metals that have growing demand, constrained or restricted supply, and are commonly used in innovative technologies.

Search is the discoverer of the St. Lewis – Port Hope Simpson CREE District, a highly prospective CREE belt located in south-east Labrador that is 62 km long and up to 2 km wide. Search owns 100% of two advanced CREE resources called the **DEEP FOX** Project ("**DEEP FOX**") and the **FOXTROT** Project ("**FOXTROT**") and additionally, significant Foxtrot-like prospects "**FOX MEADOW**", "**SILVER FOX**" and "**AWESOME FOX**". In addition, the Company has identified more than 20 other Foxtrot-like prospects in the District. Several of the Foxtrot-like prospects "drill ready" and may provide additional resources.

Search also maintains mineral licenses for other CREE mineral prospects in Labrador, including claims in the Red Wine area of central Labrador and the Henley Harbour area of south-east Labrador.

Search Minerals developed and owns 100% of the patented Direct Extraction Process technology which was developed to address the REE losses in beneficiation identified in the early work on gravity, flotation, and magnetic separation and to refine the purification processes to ensure a high quality mixed rare earth product for refining.

On August 27, 2012, as amended on November 13, 2014, the Company entered into a Mining Exploration Activities Agreement with the NunatuKavut Community Council (the "NunatuKavut"), the political representative body of the Inuit of South-Central Labrador. The agreement solidifies a relationship that has evolved through the Company's activity in and around NunatuKavut communities on the south coast. The agreement sets out a respectful way forward, meeting the interests of and ensuring mutual benefit for both parties. Key elements in the agreement address environmental protocols and safeguards for matters of historic value. The agreement also sets out hiring and business opportunities for NunatuKavut members and communities as well as certain financial considerations. The agreement will continue indefinitely unless one or both parties elect to terminate.

SUMMARY OF SIGNIFICANT ACCOMPLISHMENTS FOR THE SIX-MONTH PERIOD ENDED MAY 31, 2022 AND SUBSEQUENT

Drilling and Resource Development

On April 11th, 2022, Search announced an updated Mineral Resource Estimate for the **DEEP FOX** and **FOXTROT** projects. The Mineral Resource Estimate was prepared by SLR Consulting (Canada) Inc ("SLR"), and the Technical Report was filed on SEDAR on July 22, 2022.

The Mineral Resource estimate for the **DEEP FOX** project incorporates the newly received results from the 2021 **PHASE 3** drill program, new metallurgy recovery data, and updated Rare Earth Element price forecasts. The updated **FOXTROT** resource estimate is based on the **PHASE 1-3** drill programs and associated channel programs, new metallurgy recovery data, and updated Rare Earth Elements price forecasts. The resource estimates for both properties are based on an open pit/underground (OP/UG) mining scenario and forms the basis for the Preliminary Economic Assessment ("PEA"). A summary of the Mineral Resource estimate for **DEEP FOX** and **FOXTROT** (as of December 31, 2021) is outlined below:

Mineral Resource Classification	Tonnage - (000 t)	Grade			
		Pr (ppm)	Nd (ppm)	Dy (ppm)	Tb (ppm)
		Open P	Pit		
Indicated	8,483	381	1,422	187	32
Inferred	1,441	329	1,231	179	30
		Undergro	und		
Indicated	6,611	368	1,376	182	31
Inferred	4,862	380	1,427	191	33
Totals					
Total Indicated	15,094	375	1,402	185	32
Total Inferred	6,303	369	1,382	188	32

Notes:

- 1. CIM (2014) definitions were followed for Mineral Resources.
- 2. Open Pit Mineral Resources were reported inside a resource shell at pit discard Net Value cut-off value of \$260/t. Underground Mineral Resources were constrained with mineralization wireframes below the resource shell and validated using underground mining solids based on a Net Value cut-off value of \$335/t. Both cut-off values account for all processing, General and Administration (G&A), refining, and transportation charges. Mining costs were assumed at \$6.50/t ore mined and \$5.00/t waste mined for open pit and \$75.00/t for underground.
- 3. Net Value was assigned to blocks using metal prices, metallurgical recoveries, payables (as shown in their respective sections of the Technical Report) for each individual element.
- 4. A minimum mining width two metres was used for both open pit and underground.
- 5. Bulk density varies from 2.71 t/m3 to 2.92 t/m3.
- 6. Revenue attributable to Pr, Nd, Dy, and Tb represents 92% of the total revenue.
- 7. The estimate is of Mineral Resources only and because these do not constitute Mineral Reserves, they do not have demonstrated economic viability.
- 8. Totals may not add or multiply accurately due to rounding.

On June 3rd, 2022, Search commenced a 14,000 m drilling program. Approximately 11,000 m of drilling will be dedicated to infill resource development and exploration of Deep Fox, with two objectives: 1) expanding the resource estimate published in July 2022; and 2) upgrading the resource classifications from inferred to indicated and indicated to measured. Approximately 3,000 m of drilling will be dedicated to the geotechnical and hydrogeological characterization of the Deep Fox resource, with the objective of supporting the continued design of an open pit and underground mine, as well as the environmental review process.

Mobilization for the 2022 field season began in early May. The exploration team for the 2022 field season consists of 11 geologists, and 12 support staff which will carry out the 2022 field program. This team is led by Dr. Randy Miller, who will oversee the execution of the exploration program.

Preliminary Economic Assessment (PEA)

On June 7, 2022, Search Minerals announced the key financial metrics of a Preliminary Economic Assessment ("PEA") for the development of its **DEEP FOX** and **FOXTROT** CREE deposits located in Labrador, Canada, and the establishment of a Direct Extraction, and Hydrometallurgical processing facility on the Island of Newfoundland.

The PEA was prepared by SLR, and the technical report relating to the PEA was filed on SEDAR on July 22, 2022.

PEA Key Financial Metrics:

- The project Net Present Value (NPV) is \$2.23B (before-tax) and NPV of \$1.31B (after-tax), at an 8% discount rate;
- The pre-tax Internal Rate of Return (IRR) is 55.3%, and the after-tax IRR is 41.5%;
- The pre-tax capital payback is 1.5 years and after-tax capital payback is 1.8 years from start of production;
- Initial capital costs: \$422M (includes \$61M contingency);

- Life of Mine: 26 years;
- Annual mining production: 720,000 tonnes (at 2,000 tonnes per day);
- Net value: \$756 per tonne (net of process recoveries and payability terms);
- Operating cost: \$345 per tonne (including third party separation charges); and
- The price for Magnet Rare Earth Oxides used:
 - Neodymium oxide: USD\$212/kg;
 - Praseodymium oxide USD\$201/kg;
 - Dysprosium oxide USD\$587/kg; and
 - Terbium oxide USD\$2,493/kg.

Note: Unless otherwise indicated all values are expressed in CDN\$, Exchange rate CDN\$1 = US\$0.80

Processing Technology – DEEP FOX and FOXTROT

Search is advancing processing technology for **DEEP FOX** and **FOXTROT** in a phased approach, utilizing various magnetic, direct, and solvent extraction methods to create initial REE concentrates, REE oxides, and individual element REE oxides. Our work was initiated at SGS Canada (Lakefield) ("SGS") in 2012 with a benchmark study, followed by an initial Direct Extraction ("DX") Pilot Plant completed in 2016.

A further program of bench scale and Pilot Plant optimization using the patented Search Direct Extraction Process was successfully completed in March 2020. The optimization program produced both a 58% Rare Earth Oxide (REO) mixed rare earth carbonate concentrate, and a 99% pure mixed REO concentrate.

Search announced in April 2021 that it had completed a subsequent program of metallurgical work on magnetic concentration of material from **FOXTROT**, **DEEP FOX**, and **FOX MEADOW**. This program resulted in the further optimization of the processing circuit via utilizing various magnetic concentration techniques prior to initiating the Direct Extraction process. This magnetic separation work resulted in the production of upgraded REE concentrates (and iron oxide concentrations), significantly reducing the amount of material that needs to be treated by the Direct Extraction chemical process. The reduction in the amount of material which must be processed via Direct Extraction is expected to result in significant reductions in capital and operating cost for recovery of high-grade REE products (mixed oxide or mixed carbonate).

The materials produced via this process are low in key impurities and suitable for REE refining and separation to produce individual REOs and ultimately metallic products such as alloys and magnet materials. The production of the mixed carbonate and/or the mixed oxide concentrate samples can be obtained from either the **FOXTROT** or **DEEP FOX** material. Search will continue to work with separation companies, refineries, and potential off-take partners for further processing to high value separated rare earth oxides.

On February 6th, 2022, Search announced the commencement of the next phase of metallurgical work, utilizing a 52.9 tonne, and 19.8 tonne bulk material sample from the surficial outcrops of **DEEP FOX** and **FOXTROT**, respectively. This work is being carried out by SGS, and the results of the testing will be used as part of our "scale up" to a full commercial magnetic separation plant. A summary of the planned phased approach for the **DEEP FOX** and **FOXTROT** Processing Technology is outlined below:

Phase 1 Program - Magnetic Concentration ("MC"):

The MC process involves initial crushing and grinding of the bulk samples and processing via a series of magnetic separation devices to produce:

- 1. An initial magnetic concentrate, by utilizing a Low Intensity Magnetic Separation (LIMS) process. This concentrate contains predominantly magnetite (an iron oxide mineral);
- 2. A secondary magnetic concentrate, by utilizing a Wet High Intensity Magnetic Separation (WHIMS) process. This secondary concentrate retains the REE values extracted from the bulk material, and;
- 3. A final non-magnetic material fraction, which contains the non-magnetic material, including the mineral zircon (which contain the Zr and Hf concentrations).

Search has completed the **PHASE 1** MC program at SGS, utilizing the 52.9 tonne bulk sample from **DEEP FOX**, and the 19.8 tonne bulk sample from **FOXTROT**. The production rate for the testing was approximately 500 kg of material

per hour. The initial LIMS concentrate will be evaluated for sale as a potential iron ore concentrate. Two WHIMS (magnetic and non-magnetic) concentrates were produced comprising a total of 18-20 tonnes of REE concentrate material. These REE concentrates will be used as material for our **PHASE 2** program to further study and scale up the Direct Extraction Process for REE recovery. Finally, the non-magnetic concentrate will be studied for Zr and Hf recovery by flotation.

Phase 2 Program – Direct Extraction ("DX"): The PHASE 2 DX program is a key component for securing Newfoundland and Labrador's place in the global REE supply chain. Search's DX process is designed to efficiently and economically process the material produced via the WHIMS magnetic concentration (produced in Labrador) and produce further concentrated mixed REOs, which are required to produce individual oxides used in the production of permanent magnets. Bench and Pilot Plant scale testing has been completed. Demonstration scale production will be achieved during PHASE 2.

Phase 3 Program – Solvent Extraction ("SE"): The material produced in the PHASE 2 process will then be used for a PHASE 3 program. The PHASE 3 SE program will provide further separation into individual element REOs of the permanent magnet materials. These are the key elements which create the value in the rare earth element supply chain. Upon producing the individual element REOs, Search will demonstrate the transformation of the permanent magnet oxides into metal.

Processing Technology – SILVER FOX

Search has also completed initial metallurgical work on material from SILVER FOX. SILVER FOX contains Zr and Hf concentrations much higher than either of the FOXTROT or DEEP FOX CREE resources, or mineralized zones (FOX MEADOW and AWESOME FOX) in south-east Labrador. The testing of material from SILVER FOX was carried out by SGS, utilizing the same Magnetic Concentration processes (LIMS and WHIMS) that were developed for DEEP FOX and FOXTROT. The secondary magnetic WHIMS concentrate contained over 7% total REO. The remaining non-magnetic WHIMS material was then tested by floatation (rougher and cleaner) and produced a 43% ZrO₂ concentrate (as zircon).

CORPORATE DEVELOPMENTS

The Company completed some key transactions to strengthen the balance sheet during Q1 2022. In December 2021 and January 2022, the Company completed private placements raising gross proceeds of \$6,322,240. Of the amount raised, \$4,665,000 was from flow-through shares financings where the proceeds will be used on qualifying exploration expenditures. In addition to the private placements, 4,571,580 warrants were exercised in Q1 2022 for proceeds of \$277,511. As of February 28, 2022, the Company had working capital of \$5,206,087 to be used on exploration activities in fiscal 2022 as well as for corporate expenditures. Subsequent to February 28, 2022, an additional 17,130,267 warrants were exercised for proceeds of \$1,119,118.

In March 2020, Atlantic Canada Opportunities Agency ("ACOA") approved funding of up to \$50,000 towards the completion of two engineering studies to further advance the Company's CREE District in south-east Labrador, Canada. Both studies have been completed and will be used in future engineering and economic evaluations.

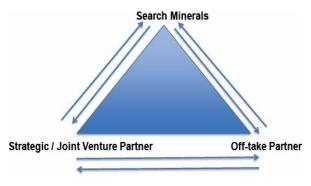
In October 2020, Search signed a Memorandum of Understanding ("MOU") with Saskatchewan Research Council ("SRC"). The Government of Saskatchewan announced \$31 million in funding for a Rare Earth Processing Facility in Saskatoon that will be owned and operated by SRC. The SRC Rare Earth Processing Facility is positioned as a catalyst to stimulate the resource sector in Saskatchewan and across Canada to generate industry investment and growth. The Processing Facility will have the ability to separate rare earth concentrates into individual rare earth oxide products using the conventional solvent extraction process. The ability to demonstrate the separation of rare earth elements, from our concentrate produced in south-east Labrador, will position Search as a potential supplier in the Canadian and North American rare earth supply chain.

In December 2020, the Company purchased the land and building in St. Lewis, Labrador for \$210,000 used for accommodations, kitchen, office, material handling, core logging/sampling and core shack. Search has been leasing

this property since 2016. Search will make this our Labrador office, as we continue to develop our CREE District in south-east Labrador.

B&A Minerals Limited ("B&A") held a 3% Net Smelter Royalty ("NSR") Royalty over the licenses contained in a large portion of the Company's CREE District in south-east Labrador. On August 11, 2021, the Company announced it had entered into a non-binding letter of intent ("LOI") to purchase a 2.5% NSR from B&A for 15,000,000 common shares. Additionally, the Company will acquire 3 full licenses and part of two other licenses from B&A. The Company will transfer one license to B&A and retain a 0.5% NSR. The Company will grant a 0.5% NSR over the five licenses above. The Company will grant B&A quarry/gem rights over four of the licenses to be transferred to the Company as part of the transaction in exchange for a 3% NSR to Search over any production from such quarry/gem rights. The 15,000,000 common shares will be restricted and released over 24 months, with 25% being released every 6 months following the closing of the transaction. On September 30, 2021, a definitive agreement was entered into and on October 13, 2021, the TSX-V provided approval of the acquisition. The transaction with B&A closed on November 30, 2021 with the issuance of the 15,000,000 common shares.

On November 10, 2020, Search and USA Rare Earth jointly announced a Technical Collaboration Framework Agreement whereby the two companies would work on several initiatives. On October 20, 2021, it was announced that Search and USA Rare Earth, LLC have signed a non-binding Memorandum of Understanding ("MOU") for an offtake of 500 tonnes/year of Neodymium (Nd) and Praseodymium (Pr) from future production at the **DEEP FOX** or **FOXTROT** deposits. The parties will continue to conduct customary, commercially reasonable due diligence in advance of entering into any definitive agreements. In



addition, USA Rare Earth exercised 4,500,000 warrants as part of the Accelerated Warrant program as announced in the Company's press release dated August 18, 2021.

This MOU is part of Search's and USA Rare Earth's development plans to expand the collaboration to include discussions regarding separation, marketing, and offtake of a portion of the future production at **DEEP FOX** and **FOXTROT**. These discussions are in line with Search's ambition to be an important contributor to the development of a North American Critical Material supply chain and USA Rare Earth's strategy of Mine-to-Magnet processing and the development of a complete and sustainable North American rare earth supply chain.

On June 24, 2021, Search Minerals was selected to participate in the Government of Canada Accelerated Growth Service ("AGS") initiative, which supports high growth companies. AGS, as a 'one-stop shop' model, provides Search with coordinated access to Government of Canada resources as Search continues to move quickly to production and contribute to the establishment of a stable and secure North American and European REE supply chain. Under AGS, Search has been partnered with a designated AGS client lead, supported by one representative from each participating government department. The Search AGS team is led by the Atlantic Canada Opportunities Agency ("ACOA").

In May 2022, the Company purchased approximately 0.925 hectares (2.35 acres) of property in the town of St. Lewis. Currently, we have mobilized 2 – 6 person trailers to house our additional team members.

OUTLOOK

Search Minerals' is well positioned to take advantage of the recent interest in securing a North American Rare Earth Element supply chain. We are also very encouraged with the recent financing activity within our sector. Our CREE District consists of 2 Projects (FOXTROT and DEEP FOX), 3 quality prospects (SILVER FOX, FOX MEADOW, and AWESOME FOX) and many other showings along a 62 km belt.

Search Minerals' focus is on exploration and development of the CREE District in south-east Labrador, Canada. This District is road accessible, on tidewater and contains quantities of elements that are in short supply and considered

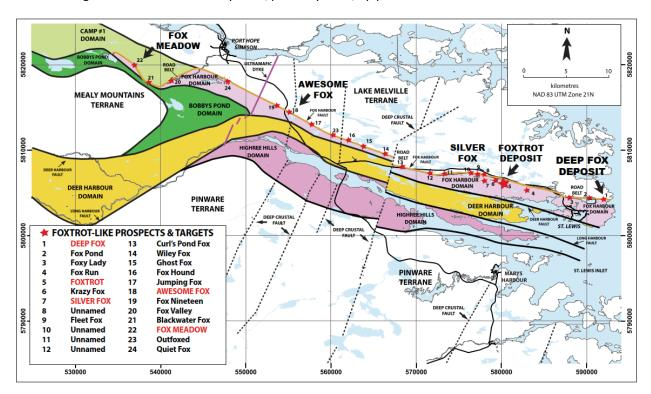
strategic or critical due to their use in green economy technologies. Based on these attributes, the Company intends to become a competitive, low-cost, environmentally responsible supplier of CREEs to the global marketplace.

To accomplish this Search will leverage its highly accessible district-scale resources in south-east Labrador and its scalable breakthrough Direct Extraction Metallurgical Process to attract a strategic partner(s) to finance to a bankable feasibility study for development of its **DEEP FOX** and **FOXTROT** Resources, and an offtake partner whose long-term commitments will provide the stable income necessary to access capital financing for projects of this size.

The near-term steps to accomplish this are discussed below:

Our continued exploration work, technology advancements, and support from our many stakeholders, has positioned Search to capitalize on strong market fundamentals in the CREE sector, driven by the global electrification of the transportation sector and current climate change initiatives, led by government.

Growth in the CREE markets is being driven by the demand for rare earth element permanent magnets used in electric motors for electric vehicles and generators in wind turbines. Permanent magnets used in these high-temperature applications use alloys which incorporate neodymium, praseodymium, dysprosium, and terbium. Search has significant resources of neodymium, praseodymium, dysprosium and terbium at **FOXTROT** and **DEEP FOX**.



DESCRIPTION OF RECENT WORK CONDUCTED IN THE ST. LEWIS - PORT HOPE SIMPSON CREE DISTRICT

DEEP FOX PROJECT

The **PHASE 3** exploration program at **DEEP FOX**, consisted of resource definition diamond drilling, channel sampling, and bulk material sampling, and was conducted throughout the 2021 field season, finishing in November 2021.

The **PHASE 3** exploration and resource definition drill program focused on infill drilling the resource from the 25 m to 200 m level. A total of 38 drill holes were advanced, including four drill holes on the 200 m level which intersected mineralization from 20 - 45 m apparent width (approximately 16 - 36 m true width). The exploration at the 200 m level indicates that mineralization has maintained thickness to this depth, and the deposit continues to be open at depth.

Assays from **PHASE 3**, combined with those from the previous drill and channel programs, have outlined a deposit that consists of a high-grade core zone that is flanked to the NW by a medium-grade zone. The high-grade core zone occurs on the surface and currently extends to a depth of at least 200 m below the surface.

The latest resource estimate for **DEEP FOX** Project incorporates data from the **PHASE 1** to **PHASE 3** drill programs. This new resource estimate incorporates new REE prices, new REE recoveries, and a new underground/open pit mining scenario and the accompanying NSR values. This resource estimate was used to support the PEA that combined the new **FOXTROT** and **DEEP FOX** resources.

Highlights of the **DEEP FOX** mineral resource estimate (OP/UG):

- 3,906,000 tonnes OP Indicated Resource (≥C\$260/t NSR cut-off);
- 1,028,000 tonnes OP Inferred Resource (≥C\$260/t NSR cut-off);
- 1,148,000 tonnes UG Indicated Resource (≥C\$335/t NSR cut-off);
- 2,269,000 tonnes UG Inferred Resource (≥C\$ 335/t NSR cut-off);
- Mineralization is open at depth (below 200 m vertical depth) and along strike;
- Phase 4 drill program is required to explore below 200m vertical depth (UG) and to increase indicated resources underground.

The on-going **PHASE 4** exploration program at **DEEP FOX** consists of resource definition, geotechnical, and hydrogeological diamond drilling (totaling 14,000 m), and channel sampling. 11,000 m of drilling will be dedicated to infill resource development and exploration, with the objective of expanding the resource estimate and upgrading resource classifications published in April 2022. Approximately 3,000 m of drilling will be dedicated to the geotechnical and hydrogeological characterization of the Deep Fox resource, with the objective of supporting the design of an open pit and underground mine, as well as providing data for the environmental review process.

The **PHASE 4** exploration program is designed to increase the level of confidence in the mineral resource to the 200 m level, while also collecting the necessary geotechnical and hydrogeological information required for Bankable Feasibility Study.

FOXTROT PROJECT

A new resource estimate is now available for the **FOXTROT** Project using new REE prices, new REE recoveries and a new underground/open pit mining scenario which incorporate new NSR values. This resource estimate was used to support the PEA that combined the new **FOXTROT** and **DEEP FOX** resources.

Highlights of the **FOXTROT** mineral resource estimate; open pit (OP) and underground (UG):

- 4,577,000 tonnes OP Indicated resource (≥C\$260/t NSR cut-off);
- 413,000 tonnes OP Inferred resource (≥C\$260/t NSR cut-off);
- 5,462,000 tonnes UG Indicated resource (≥C\$335/t NSR cut-off);
- 2,593,000 tonnes UG Inferred resource (≥C\$335/t NSR cut-off);
- Mineralization is open at depth below 450m vertical depth;
- A Phase 4 infill drill program is required to increase and improve UG resources.

Additional drilling on **FOXTROT** may be required in the preparation of a Bankable Feasible Study.

FOX MEADOW PROSPECT

FOX MEADOW was originally discovered in 2012 by a small channel program on outcrop that exhibited magnetic/radiometric anomalies. Subsequent channels in 2013 and 2016 discovered two mineralized zones, one to the south and one to the north, that exhibited low to medium grade CREE mineralization. Trenching by hand indicated that mineralization also occurred in overburden-covered treed areas.

The 2018 channel program consisted of trenching with a mini-excavator in overburden-covered treed areas. Two 2016 channels were extended to the south and north of the exposed outcrop. Results from the north indicated that mineralization disappears in a northerly direction. Results from the south discovered medium- to high-grade mineralization. One channel (FMC-18-01) gave a mineralized zone of medium- to high-grade mineralization of about 32m wide. The second channel (FMC-18-02) gave medium- to high-grade mineralization for the final 11 m of the channel; the mineralized zone extends under the overburden to the south of the channel.

Search's Summer 2019 exploration program included a Remotely Piloted Aerial System (RPAS, or drone) magnetometer survey and another channelling program. The RPAS magnetometer survey results indicated that the CREE mineralization at **FOX MEADOW** is up to 650 m long. When the additional channelling completed in 2019 (totalling 308.1 m in 6 channels), is compiled with previous channels, the mineralized zone appeared to have a strike length of at least 500 m and a width of up to 124 m. In 2019, the previous north and south mineralized zones have been joined as two composite channels of 124 m and 112 m span the combined zones. Most of the new channels occurred in overburden-covered treed areas that required trenching with a mini-excavator to expose bedrock.

Highlights of the 2019 channel program:

- **FOX MEADOW** (all true widths) exhibits higher grade mineralization (> 190 ppm Dy) measuring at least 21.2-46.0 m over 200 m strike length; and, measured at least 7.1 m to 46.0 m over 450 m strike length;
- Channel assay highlights (all true widths):
 - o Section FMC-19-01: 244 ppm Dy, 1098 ppm Nd, 270 ppm Pr, 838 ppm La over 15.79 m;
 - Section FMC-19-02: 234 ppm Dy, 1184 ppm Nd, 296 ppm Pr, 943 ppm La over 7.8 m;
 - Section FMC-19-03: 221 ppm Dy, 990 ppm Nd, 241 ppm Pr, 763 ppm La over 10.84 m;
 - o Section FMC-19-04: 269 ppm Dy, 1486 ppm Nd, 370 ppm Pr, 1126 ppm La over 4.61 m;
 - Section FMC-19-05/06: 220 ppm Dy, 1456 ppm Nd, 373 ppm Pr, 1399 ppm La over 3.23 m.
- Section FMC-19-01 contains 85.1 m higher grade mineralization over 123.6 m total thickness;
- **FOX MEADOW** CREE mineralization is similar to **DEEP FOX** and **FOXTROT**; becoming a third potential CREE deposit in the Port Hope Simpson St. Lewis CREE District of south-east Labrador.

In 2020, a trenching/channeling in 2020, a UAV magnetic survey (2019) and mapping/prospecting outlined two mineralized zones on the surface at **FOX MEADOW**: a NW zone and SE zone, which when combined is at least 790m long.

The 2020 channel/trenching program consisted of 4 channels: one new channel spanning the NW zone of mineralization, one channel extending a previous channel to span the SE zone and two channels to extend another previous channel in the NW zone.

Highlights of the FOX MEADOW 2020 channel program:

- Channel assay highlights (all true widths):
 - o Section FMC-20-01 (NW): 11,933 ppm Zr, 237 ppm Dy, 1,443 ppm Nd, 267 ppm Hf, over 8.17m;
 - Section FMC-20-03 (SE): 12,157 ppm Zr, 208 ppm Dy, 1,165 ppm Nd, 269 ppm Hf over 16.17m;
 - Section FMC-20-04 (NW): 17,378 ppm Zr, 259 ppm Dy, 1,552 ppm Nd, 372 ppm Hf over 8.91m;
- Current channel program indicates that the NW mineralized zone is at least 175m wide and 425m long, and, the SE mineralized zone is at least 116m wide and 365m long; 790m combined length;
- **FOX MEADOW** combined (NW and SE zones) surface extent is much greater than the **FOXTROT** and **DEEP FOX** surface extents, which are 350-450 m long and up to 40m thick.

The 2021 channel program consisted of 3 new channels and extension of three previous channels for a total of 545m.

Highlights of the FOX MEADOW 2021 channel program:

- Channel assay highlights (all true widths):
 - o FMC-21-02B (SE zone): 30,190 ppm Zr; 272 ppm Dy; 1,592 ppm Nd; 702 ppm Hf, over 4.20 m;
 - o FMC-21-02B (SE zone): 14,410 ppm Zr; 195 ppm Dy; 1,051 ppm Nd; 322 ppm Hf over 25.85 m; and

FMC-21-03 (SE zone): 10,704 ppm Zr; 213 ppm Dy; 1,212 ppm Nd; 246 ppm Hf over 6.71 m

Results indicate that the NW mineralized zone is at least 175 m wide and 425 m long, and the SE mineralized zone is at least 154 m wide and 365 m long; with a combined length of 790m. The mineralization is open to the NW and SE; another channel program is planned for 2022 to trace the surface mineralization to the NW and SE. This combined surface expression is significantly longer and wider than the surface expressions of the nearby and related **FOXTROT** and **DEEP FOX** Resources. The **FOX MEADOW** mineralization is similarly hosted by peralkaline volcanic rocks and exhibits similar grades of the REE magnet materials (Nd, Pr, Tb and Dy) as **FOXTROT** and **DEEP FOX**. Visual observations indicate that the mineralization is still open to the SW and the south. Search would like to commence a 6,000 m drill program at Fox Meadow in the fall 2022 pending manpower and funding.

SILVER FOX PROSPECT

SILVER FOX was originally discovered in 2012 by a small channel program on outcrop that exhibited magnetic/radiometric anomalies. Subsequent channels in 2018 and 2019 outlined a thin mineralized zone that gave low to medium grade CREE mineralization and high-grade Zr and Hf mineralization. This mineralized zone stretches over 650m of strike length and occurs about 2 km west of the **FOXTROT** Deposit.

Channelling in 2012 and 2018 consisted of five channels that outlined two zones along strike from each other that were separated by an outcrop poor zone. The 2019 channel program, using a mini excavator to expose bedrock to extend one channel and make three more channels between the channels from the previous programs.

The **SILVER FOX** mineralized zone contains low to medium grade CREE mineralization, when compared to **FOXTROT**, **DEEP FOX** and **FOX MEADOW**, however it has much higher zirconium and hafnium values than these other zones; **SILVER FOX** is being evaluated as a Zr + Hf resource with minor CREE.

Highlights of the 2019 **SILVER FOX** channel program:

- **SILVER FOX** (all true widths) exhibits high grade Zr (Hf, Nd, Pr, Dy, Tb) mineralization ranging from 3.63 to 8.83m wide over 650m strike length; Channel assay highlights (all true widths):
 - Section FSC-19-04: 26,389 ppm Zr, 110 ppm Dy, 1494 ppm Nd, 409 ppm Pr, over 7.14m;
 - Section FSC-18-01: 28,965 ppm Zr, 96.7 ppm Dy, 1249 ppm Nd, 348 ppm Pr over 6.49m;
 - Section FSC-12-02: 25,466 ppm Zr, 89.1 ppm Dy, 1281 ppm Nd, 348 ppm Pr over 8.83m;
- **SILVER FOX** contains Zr (Hf) values much higher than any other CREE resource (**FOXTROT** or **DEEP FOX**) or mineralized zone (**FOX MEADOW** or **AWESOME FOX**) in south-east Labrador.

The 2020 trenching/channeling (seven channels), and mapping/prospecting indicate that the surface expression of this mineralized zone is up to 8.8m wide and 1120m long. The program consisted of two infill channels in areas of poor outcrop, two channels to explore to the west of previous channels, two channels to explore to the east of previous channels and the extension of one previous channel. This program identified two thicker high grade Zr (Hf) mineralized zones: a 550m long West Zone and a 180m long East Zone. Mapping traced this stratigraphy over 2 km eastward to the Foxtrot deposit.

Highlights of the 2020 **SILVER FOX** channel program:

- **SILVER FOX** (all true widths) exhibits high grade Zr (Hf, Nd, Pr, Dy, Tb) mineralization ranging from 3.00 to 8.83m wide over two zones: East Zone 550m long and West Zone 180m long;
- Channel assay highlights (all true widths):
 - Section FSC-20-01: 23,229 ppm Zr, 99.3 ppm Dy, 1222 ppm Nd, 570 ppm Hf, over 6.51m;
 - Section FSC-20-02: 24,308 ppm Zr, 87.4 ppm Dy, 1212 ppm Nd, 582 ppm Hf over 7.64m;
 - Section FSC-20-04: 22,949 ppm Zr, 106 ppm Dy, 1337 ppm Nd, 596 ppm Hf over 6.38m;
- SILVER FOX contains Zr (Hf) values much higher than any other CREE resource (FOXTROT and DEEP FOX) or mineralized zone (FOX MEADOW and AWESOME FOX) in south-east Labrador.

The proposed 2022 exploration program for **SILVER FOX** will consist of 7 infill channels and 2 channels on the edge of the known mineralized zone, for a total of approximately 200 m of channel. This program should make the **SILVER FOX** mineralized zone ready for a drill program in 2023 or 2024.

AWESOME FOX PROSPECT

AWESOME FOX was originally discovered in 2012 and channeled in 2013 and 2014. A UAV drone magnetometer survey in 2019 outlined a continuous magnetic anomaly on the property that contained all previous channels. The 2020 channel program was designed to test the anomaly on the property. Seven channels were trenched and sampled in areas of little or no outcrop. Assays indicate that the mineralized zone is at least 850m long and from 4-43m thick; includes high grade subzones 3-4m thick.

Additional channels and extensions to previous channels are required to better define the surface extent of the known medium- to high-grade mineralization; an infill channel program is planned for the 2023 exploration season. Mineralization is hosted by felsic peralkaline volcanic rocks similar to those at the nearby **FOXTROT** and **DEEP FOX** deposits, and the **SILVER FOX** and **FOX MEADOW** mineralized zones.

Highlights of the 2020 channel program at **AWESOME FOX**:

- The 2020 and previous channel programs indicate that mineralization within the UAV magnetic anomaly is at least 850m long and 4-43 m thick;
- Channel assay highlights (all true widths):
 - Section FMC-20-02: 11,146 ppm Zr, 247 ppm Dy, 1,533 ppm Nd, 379 ppm Pr, over 3.34m;
 - Section FMC-20-03: 17,079 ppm Zr, 198 ppm Dy, 1,191 ppm Nd, 306 ppm Pr over 4.31m;
 - Section FMC-20-07: 14,562 ppm Zr, 211 ppm Dy, 1,142 ppm Nd, 298 ppm Pr over 3.97m;
 - Channels outline several medium- to high-grade zones within low-grade mineralization.

RED WINE CREE DISTRICT, CENTRAL LABRADOR

Search staked eight new licenses in 2021, adding to the package of two older licenses, and two other properties (4 licenses) through option agreements in the Red Wine District of central Labrador, about 140 km NE of Churchill Falls. The 2021 exploration program consisted of helicopter-supported prospecting, geological mapping and sampling (grab and channel) in five different projects. This work was in preparation for larger programs in the district in 2022-23.

The Narnia Hill Project in the district consists of License 025298, staked in 2009, and new Licenses 032428, 032586 and 032704, staked in early 2021. The 2021 program looked for REE mineralization associated with peralkaline volcanic rocks in/near a volcanic vent. Mapping was carried out on parts of two licenses and several small channel samples were obtained from the 4 licenses of this project.

The Merlot Project consists of the north central part of License 013144, staked in 2009, and new Licenses 032044, 032427 and 032588 staked in early 2021. The 2021 program consisted of prospecting, mapping, grab sampling and channel sampling to expand the extent of the known Merlot-type heavy REE peralkaline pyroxenite-hosted mineralization. Mapping and sampling on Licenses 013144 and 032044 indicate that there are several mineralized zones on both licenses that require further exploration work including trenching, channeling, mapping and sampling in 2022-23.

Merlot-type REE mineralization has also been reported in new License 032427, staked in early 2021. The 2021 program's focus was on obtaining grab samples for further evaluation.

Two additional licenses were staked around the Mann#1 option discussed below. The 2021 exploration program on these licenses and the optioned property consisted of grab samples on the new licenses and observation of the previous work on the option property including extensive channels and logging/observation/sampling of drill core from the property.

The two licenses of the Two Tom Lake option discussed below were visited in 2021 to obtain grab samples, to observe previously cut channels and to sample/log some drill core from the property.

The Company signed two new option agreement for properties within the Red Wine District as follows:

Option Agreement - Two Tom Property

On June 14, 2021, the Company entered into an option agreement (the "Option Agreement") with United Gold Inc, Aubrey Budgell and Donna Lewis (the "Vendors") for an option to acquire an undivided 100% interest in and to certain claims known as the Two Tom Property (the "Two Tom Property").

The Two Tom Property consists of two licenses (027378M and 016522M) totaling 16 claims

Under the terms of the Option Agreement, the Company may earn the undivided 100% interest in the Two Tom Property by making aggregate cash payments of \$200,000 and by issuing an aggregate of 1,600,000 common shares of the Company over a period of three years as follows:

- pay \$40,000 (paid) and issue 400,000 common shares on the acquisition date (issued);
- pay \$50,000 (paid) and issue 400,000 common shares on or before July 2, 2022 (issued);
- pay \$50,000 and issue 400,000 common shares on or before July 2, 2023; and,
- pay \$60,000 and issue 400,000 common shares on or before July 2, 2024.

The Vendors were granted a 3.0% net smelter return royalty. The Company may, at any time, purchase 2.0% of the net smelter return royalty for \$2,000,000.

Letter Agreement – Mann Property and Two Tom Property claim

On June 15, 2021, the Company entered into a binding letter agreement (the "Letter Agreement") with Roland Quinlan and Eddie Quinlan (the "Vendors") for an option to acquire an undivided 100% interest in and to certain claims known as the Mann#1 claims (the "Mann Property") and another claim proximal to the Two Tom Property.

The Mann Property consists of license 027380M (4 claims, 1 square km) and the Two Tom Property consists of license 027384M (16 claims, 5 square km).

Under the terms of the Letter Agreement, the Company may earn the undivided 100% interest in the claims by making aggregate cash payments of \$200,000 and by issuing an aggregate of 1,600,000 common shares of the Company over a period of four years as follows:

- pay \$20,000 (paid) and issue 400,000 common shares on the acquisition date (issued);
- pay \$30,000 (paid) and issue 400,000 common shares on or before July 2, 2022 (issued);
- pay \$60,000 and issue 400,000 common shares on or before July 2, 2023;
- pay \$60,000 and issue 300,000 common shares on or before July 2, 2024; and,
- pay \$30,000 and issue 100,000 common shares on or before July 2, 2025.

The Vendors were granted a 3.0% net smelter return royalty. The Company may, at any time, purchase 2.5% of the net smelter return royalty for \$2,000,000.

Impact Assessment

In preparation for advancing the Impact Assessment process the Company has initiated environmental baseline studies that include both **FOXTROT** and **DEEP FOX** sites. In April 2021, it was determined that the original project registration filed in 2016 with the Province of Newfoundland and Labrador should be allowed to lapse and that a revised project registration which reflects updated project configuration would be required. Additionally, the Impact Assessment Agency of Canada ("IAAC") provided notice the federal process would lapse in 2022. Search Minerals will be submitting a revised Project Description document which is based on the updated PEA to the relevant agencies.

Direct Extraction Process Refining

Search Minerals completed a successful \$1.9M pilot plant operation in June 2017 using the proprietary Direct Extraction Process at SGS Canada (Lakefield) ("SGS") Lakefield, Ontario. The pilot plant provided Search with a sample of a 99% high purity mixed rare earth oxide concentrate ("REO Concentrate") for further testing at separation facilities. The Company has been in continued discussion with various separation refineries whom have either tested the material or reviewed the technical information from the pilot plant. The funding of the pilot plant was provided by \$750,000 from the Newfoundland and Labrador Department of



Tourism, Culture, Industry and Innovation ("TCII") and \$500,000 from the Atlantic Canada Opportunities Agency ("ACOA").

In conjunction with processing the **FOXTROT** material during the pilot plant operation, a bench-top demonstration test of the **DEEP FOX** mineral sample was also completed at **SGS**. The test highlights provided extractions of 90.8% Neodymium, 90.5% Praseodymium, 81.3% Dysprosium and 82.5% Terbium, which compare favorably with the extractions from the **FOXTROT** recent pilot plant studies.

On November 28, 2018, Search received a further research and development funding commitment from **TCII** and **ACOA** totaling \$606,537 to assist in the refinement and optimization of the Search Minerals Direct Extraction Process. The total program cost was estimated to be \$806,000 and TCII and ACOA reimbursing Search for \$606,537 of the allowable costs.

The bench and pilot plant portion of the project has been completed and has produced the following highlights:

- Best extraction of 87% Neodymium (Nd), 88% Praseodymium (Pr), 77% Dysprosium (Dy) and 78% Terbium (Tb) by acid treatment/water leaching of -0.5 mm crushed **FOXTROT** Deposit material.
- As an alternative, the precipitation of a mixed rare earth carbonate with 58% REO content was demonstrated after supplemental removal of aluminum from the zinc free solution.
- Effective removal of uranium from the primary water leach solution or the secondary releach solution using ion exchange. Uranium was reduced to below detection limit in solution. Similarly, thorium was removed below the detection limit from the secondary releach solution using solvent extraction technology.

The information from this program will ultimately be used to design and operate future demonstration and commercial processing plants.

Also, Search is exploring the opportunity to build and operate a demonstration plant. This demonstration plant would provide Search with substantially more REE Carbonate or REO Concentrate for further refining and certifications required to secure an off-take agreement. Search would look to secure funding for the demonstration plant with a mixture of alternative financings, equity financings and various government assistance programs.

In March 2020, Atlantic Canada Opportunities Agency ("ACOA") approved funding of up to \$50,000 towards the completion of two engineering studies to further advance the Company's CREE District in south-east Labrador, Canada. These studies have been completed and will be used to support future capital and operating cost estimates as part of our new Preliminary Economic Assessment ("PEA") on the **DEEP FOX** and **FOXTROT** deposits.

Technical Collaboration agreements

SRC

On October 29, 2020, Search and Saskatchewan Research Council ("SRC") signed a Memorandum of Understanding. The Government of Saskatchewan recently announced \$31 million in funding for a Rare Earth Element Processing Facility in Saskatoon that will be owned and operated by SRC. The SRC Rare Earth Element Processing Facility is positioned as a catalyst to stimulate the resource sector in Saskatchewan and across Canada to generate industry investment and growth. The Processing Facility will have the ability to process rare earth element concentrates into individual rare earth oxide products using the conventional solvent extraction process. The ability to demonstrate the separation of rare earth elements, from our concentrate produced in south-east Labrador, will position Search as a potential supplier in the Canadian and North American rare earth element supply chain.

USA Rare Earth

On November 10, 2020, USA Rare Earth and Search established a technical collaboration for the purpose of working jointly and collaboratively to advance the development of the mineral resources held by each company. This will involve technical assistance through joint technical meetings, sharing of data, site visits and reviews and collaboration around the engineering and development of the Critical Material projects.

Current and Future Rare Earth Element Market

Ford, GM and Fiat/Chrysler along with Federal and Provincial funding, have committed to making electric vehicles in Ontario. Having Original Equipment Manufacturers ("OEM") producing electric cars could help build the rare earth element supply chain in Canada.

We believe the upward trending expansion of the rare earth element permanent magnet market will continue and our project could be poised to benefit from this expected growth. Search Minerals is seeking various ways to link with these government mandated initiatives as the growth in electric vehicle and clean and green technologies are expanding and rare earth elements are a key ingredient to meet these challenges.

MINERAL PROPERTIES


The rare earth elements ("REE") mentioned are defined as follows:

La — Lanthanum, Ce — Cerium, Pr — Praseodymium, Nd —

Neodymium, Pm — Promethium, Sm — Samarium, Eu — Europium,
Gd — Gadolinium, Tb — Terbium, Dy — Dysprosium, Ho — Holmium,
Er — Erbium, Tm — Thulium, Yb — Ytterbium, Lu — Lutetium and Y —

Yttrium. Additional elements of interest are Zr — Zirconium and Nb — Niobium.

Although the Company has taken steps to verify title to mineral properties in which it has an interest, in accordance with industry



standards for the current stage of exploration of such properties, these procedures do not guarantee a clear title. Property title may be subject to unregistered prior agreements and regulatory requirements. The Company is not aware of any disputed claims of title.

<u>St. Lewis – Port Hope Simpson CREE District, southeastern Labrador</u>

Search Minerals Inc. began exploring for Rare Earth Elements ("REE") near the communities of St. Lewis and Port Hope Simpson in 2009. Early in the exploration cycle it became apparent that the company-discovered NW trending Fox Harbour volcanic belt contained significant quantities of REE, Zr and Hf and had the potential to be a prolific District. The **FOXTROT** deposit, on which a favourable Preliminary Economic Assessment ("PEA") now exists (updated in April 2016 and July 2022), was discovered in 2010 through systematic follow-up of coincident airborne

radiometric/magnetic anomalies. More than 20 additional prospects were identified within a 62 km long belt that was staked by Search in 2009-2010.

Search controls a rapidly emerging CREE District in south-east Labrador that is road accessible and on/near tidewater. The **FOXTROT** Deposit was the first of four important discoveries. The Company recently completed three drill programs, totaling 12,000m, and produced a new mineral resource estimate at **DEEP FOX**, the second discovery, an updated PEA was published in July 2022; the Phase 4 drill program in on-going A channel sampling program is planned for **FOX MEADOW** and **SILVER FOX**, the third and fourth discoveries. Surface channel sample and drill core sample assays at **DEEP FOX** yielded average grades at least 15% higher than channels at **FOXTROT**. Search has identified more than 20 other prospects in this highly accessible District and has developed a proprietary, scalable, hydrometallurgical process to optimize every opportunity to position as a competitive low-cost supplier of CREE well into the future. Search enjoys tremendous support from the Government of Canada and the Government of Newfoundland and Labrador, both of which have financially supported the development of our proprietary metallurgical process. In addition, Search personnel on the ground have built strong relationships with local communities and with the Nunatukavut Community Council who represent the local indigenous people. All of these factors will help to ensure that our project can be brought into production at relatively low capital and operating costs and in a timely manner.

Foxtrot Project

Foxtrot, the company's first major discovery, is located approximately 10 km west of St. Lewis and 12 km west of Deep Fox. It was discovered in 2010 during follow-up prospecting over combined fixed-wing airborne magnetic and radiometric survey anomalies. The name acknowledges its location in the Fox Harbour Volcanic Belt.

The detailed exploration program on the Foxtrot property began in 2010, with prospecting and channel sampling. An extensive channel sampling program commenced in 2010 and continued through 2015, consisting of 36 channels in 2010, 36 channels in 2011, five channels in 2012, two channels in 2014, and 25 channels in 2015.

Drilling was conducted in three phases from 2010 to 2012:

- Phase I October 2010 to February 2011 (24 drill holes)
- Phase II May 2011 to July 2019 (19 drill holes)
- Phase III October 2011 to February 2012 (29 drill holes)

A geological model was developed for Foxtrot and Foxtrot-like CREE mineralization using channel, drilling, geological mapping, and geophysical data. This style of mineralization is hosted by peralkaline volcanic rocks located within or near the volcanic cauldera. The Fox Harbour Volcanic Belt, consisting of peralkaline volcanic and related rocks, hosts several significant CREE deposits and mineralized zones. This model was instrumental in the Deep Fox, Fox Meadow, Silver Fox and Awesome Fox discoveries.

Deep Fox Project

(Formerly called the Deepwater Fox Prospect)

DEEP FOX is located 12 km east of the **FOXTROT** deposit and became Search's second major discovery within the Fox Harbour Volcanic Belt (part of the CREE District) following an initial channel sampling program during the 2014 field season. The Deep Fox project is located atop a hill, nearby the abandoned fishing community of Deepwater Creek.

The **DEEP FOX** project is easily accessed via a recently constructed 1.5 km long bush road beginning near the St. Lewis Airport. The 53 initial channel assay samples taken at **DEEP FOX** were used to plan a much more extensive channel sampling program in 2015 in which 16 channels were sampled. A further 5 infill channels were completed in 2017, four channel extensions completed in 2018, and three channels completed in 2019 to support the drill programs. Including all four completed channeling programs, a total of 24 channels have been cut at the **DEEP FOX** project and 1156 samples have been collected and analyzed.

The resources delineated at **DEEP FOX** would be close enough to the proposed **FOXTROT** mine development to provide additional feed to either extend the life of the overall operation and/or to facilitate a scaling-up for greater operational economies.

The geological model developed for the **FOXTROT** deposit indicates that peralkaline volcanic rock hosted mineralization observed on surface also occurs at intersection depths (vertically below the surface) of at least 400m (mineralization is open at depth). At **FOXTROT** the mineralization, both higher and lower grades, dips at 70-90° towards the north and extends continuously from the surface to the deepest intersection; specific geological units can be followed from the surface to each progressively deeper drill hole.

Like the **FOXTROT** Deposit, the **DEEP FOX** REE deposit occurs in the Fox Harbour volcanic belt, is hosted by peralkaline felsic volcanic rocks and dips 70-90° towards the north. The twenty-three drill holes of Phase 1 and Phase 2 at **DEEP FOX** indicate high CREE grades and significant widths both underground and on surface. These are similar to or higher than those found at **FOXTROT**. The **DEEP FOX** mineral resource estimate, based on Phase 1 and Phase 2, was completed on November 12, 2019. The thirty-eight holes of Phase 3 have been combined with the previously drilled holes to provide a new mineral resource estimate (April 11, 2022) for the updated PEA in 2022.

The on-going **PHASE 4** exploration program at **DEEP FOX** consists of resource definition, geotechnical, and hydrogeological diamond drilling (totaling 14,000 m), and channel sampling. 11,000 m of drilling will be dedicated to infill resource development and exploration, with the objective of expanding the resource estimate and upgrading resource classifications published in April 2022. Approximately 3,000 m of drilling will be dedicated to the geotechnical and hydrogeological characterization of the Deep Fox resource, with the objective of supporting the design of an open pit and underground mine, as well as providing data for the environmental review process.

The **PHASE 4** exploration program is designed to increase the level of confidence in the mineral resource to the 200 m level, while also collecting the necessary geotechnical and hydrogeological information required for Bankable Feasibility Study.

Fox Meadow Prospect

The **FOX MEADOW** discovery is located 11km west of Port Hope Simpson and 1km southeast of a graveled forest access road, which extends southwestward from the paved Trans Labrador Highway. Mineralization coincides with two overlapping magnetic anomalies approximately 1.2km long and 250m wide. Geological mapping and channel sampling indicate that the mineralization occurs in a band up to 124m wide and at least 790m long. Medium- to high-grade mineralization within this band is up to 42m wide.

The observed surface dimensions of the high-grade mineralization at **FOX MEADOW** are now larger than both **FOXTROT** Deposit (10-14m wide and 400m long) and **DEEP FOX** Prospect (up to 34m wide and 500m long). CREE channel sample assays from **FOX MEADOW** are similar to those at **DEEP FOX** and **FOXTROT**, affirming that **FOX MEADOW** is the third substantial Foxtrot-like mineralized zone in the District.

The **FOX MEADOW** prospect is located about 60 km from **DEEP FOX** and 50 km from **FOXTROT** by gravel and paved roads.

Silver Fox Prospect

The **SILVER FOX** discovery is located 14 km west of St. Lewis, 2 km west of **FOXTROT** and about 1 km south of an all-season graveled road. Geological mapping and channel sampling indicate that the mineralization occurs in a low-to medium-grade CREE band up to 9m wide and at least 1100m long; this mineralized zone is thinner than the nearby **FOXTROT** zone and the other two larger CREE prospects. However, Zr + Hf values at **SILVER FOX** are about twice those of the three major CREE mineralized zones/resources. **SILVER FOX**'s Zr + Hf mostly occurs in the mineral Zircon; this mineralization-type is being evaluated as a Zr + Hf mineralized zone with minor CREE.

Awesome Fox Prospect

This Foxtrot-like deposit has many characteristics similar to **FOX MEADOW**: 1) low U and Th values, 2) significant High-Zr Pantellerite zones, 3) magnetite-bearing and magnetite-absent mineralized zones, and, 4) relatively large dimensions. Also, like **FOX MEADOW**, it appears that many more channels and extensions to previous channels are required to more accurately define the dimensions of the mineralized zone.

The mineralized zone is at least 850m long and 4-43m thick.

Most of this area is tree and overburden-covered and needs an excavator to expose bedrock for sampling.

Red Wine CREE District, Central-Labrador

On June 28, 2015, the Company purchased from Great Western Minerals Group Ltd. ("GWMG") its 50% interest in the Red Wine Property for \$20,000. GWMG had acquired its interest in the Red Wine Property pursuant to an option agreement between the Company and GWMG dated July 23, 2010. Following the acquisition, the Company now owns 100% of the Red Wine Property. Although the Company has written-down costs for accounting purposes, the Company still holds the Red Wine Property. The Red Wine property is located approximately 80 km north-east of Churchill Falls, Labrador.

Two Tom Lake

The Two Tom Lake option encompasses Nb-Be-LREE (Nd, Pr) mineralization hosted in a peralkaline syenite and related volcanic rocks. Part of this mineralization was drilled in 2010-2011 to produce a low quality 43-101 resource. Plans for 2022-23 consist of mapping, prospecting and channel sampling.

Mann #1

This showing has Nb-Be-LREE (Nd, Pr) mineralization that is similar to that at the Two Tom Lake project. Historical work in 2010-2011 consisted of channel and sampling programs. The 2022-23 program will consist of channel sampling on the property and data compilation.

RESULTS OF OPERATIONS

The Company had a loss of \$2,195,272 (\$0.01 per share) for the six months ended May 31, 2022 as compared to a loss of \$430,673 (\$0.00 per share) for the six months ended May 31, 2021. The table below details certain non-cash or unusual transactions that for the purposes of this discussion have been adjusted out of the reported loss to produce an adjusted loss that forms a better basis for comparing the period over period operating results of the Company.

	2022	2021
	(\$)	(\$)
Loss for the period as reported	(2,195,272)	(430,673)
Add (deduct):		
Amortization	53,894	26,492
Accretion expense	-	14,443
Finance charge on leases	-	269
Interest expense	-	30,895
Loss on debt settlement / refinancing	-	16,831
Share-based compensation – stock options	1,497,890	-
Adjusted loss for the period (1)	(643,488)	(341,743)

⁽¹⁾ Adjusted loss for the period is not a term recognized under IFRS.

- Amortization increased during the period due to the additions to equipment.
- The Company granted 11,550,000 stock options in February 2022. The options vested on the date of grant.

The increase in the adjusted loss for the six months ended May 31, 2022 compared to the six months ended May 31, 2021 is the net result of a number of differences in various expenses as follows:

- Accounting and audit fees of \$44,827 (2021: \$34,878) are comprised of fees to maintain the accounting records and prepare financial reports as required.
- Administration expense and management fees of \$155,000 (2021: \$91,667) are comprised of fees paid to executive management of the company. The increase in fees was due to increased compensation to the Chief Executive Officer and the appointment of the Chief Operating Officer.
- Consulting fees of \$52,550 (2021: \$7,000) were fees paid to a director and to a consultant for corporate advisory services.
- Legal fees of \$37,312 (2021: \$38,650) are general legal fees to comply with various regulations and general business requirements.
- Office and miscellaneous expenses of \$102,073 (2021: \$60,761) includes insurance, office expenses, memberships and subscriptions as well as other miscellaneous expenses.
- Regulatory and transfer agent fees of \$78,375 (2021: \$65,940) are fees paid to maintain the listing on the TSX-V, the OTCQB and other transaction fees.
- Shareholder communications of \$75,651 (2021: \$nil) are fees incurred to market the Company to current and potential investors.
- Travel and accommodation expenses of \$19,464 (2021: \$nil) includes executive travel to the properties in Newfoundland as well as travel for investor relations purposes.

QUARTERLY INFORMATION

The following is selected financial data from the Company's unaudited quarterly financial statements for the last eight quarters ending with the most recently completed quarter, being the three months ended May 31, 2022.

	Three Months Ended (\$)			
	May 31, 2022	Feb 28, 2022	Nov 30, 2021	Aug 31, 2021
Total Revenues	-	-	-	-
Loss	(342,500)	(1,852,772)	(326,863)	(1,317,048)
Loss Per Share (basic and				
diluted) ⁽¹⁾	(0.00)	(0.00)	(0.00)	(0.00)
Total Assets	27,296,971	27,295,477	21,647,044	17,771,531
Total Liabilities	2,106,049	1,863,976	802,980	819,737
Shareholders' Equity	25,190,922	25,431,501	20,844,064	16,951,794

	Three Months Ended (\$)			
	May 31, 2021	Feb 28, 2021	Nov 30, 2020	Aug 31, 2020
Total Revenues		-	-	-
Loss	(238,276)	(192,397)	(740,385)	(244,486)
Loss Per Share (basic and				
diluted) ⁽¹⁾	(0.00)	(0.00)	(0.00)	(0.00)
Total Assets	17,255,297	14,269,607	13,903,055	13,588,893
Total Liabilities	692,761	1,753,967	2,298,228	3,365,308
Shareholders' Equity	16,562,536	12,515,640	11,604,827	10,223,585

⁽¹⁾ The basic and diluted calculations result in the same values.

FINANCING ACTIVITIES

Subsequent to May 31, 2022, the Company completed financings as follows:

• 16,536,783 share purchase warrants at \$0.07 were exercised for proceeds of \$1,157,575. As at May 31, 2022, the Company had received \$51,628 of proceeds in advance towards the exercise of these share purchase warrants.

During the six months ended May 31, 2022, the Company completed financings as follows:

- 915,064 share purchase warrants at \$0.07 were exercised for proceeds of \$63,054 and 4,250,000 share purchase warrants at \$0.06 were exercised for proceeds of \$255,000.
- On December 22, 2021, the Company completed a private placement of 18,540,000 flow-through common shares at a price of \$0.25 per flow-through common share for gross proceeds of \$4,635,000.
- On December 22, 2021, the Company completed a private placement of 3,711,113 units at a price of \$0.18 per unit for gross proceeds of \$668,000. Each unit is comprised of one common share and one share purchase warrant. Each whole warrant entitles the holder thereof to purchase an additional common share of the Company at a price of \$0.25 per common share up to December 22, 2023.
- On January 27, 2022, the Company completed a private placement of 120,000 flow-through common shares at a price of \$0.25 per flow-through common share for gross proceeds of \$30,000.
- On January 27, 2022, the Company completed a private placement of 5,495,777 units at a price of \$0.18 per unit for gross proceeds of \$989,240. Each unit is comprised of one common share and one share purchase warrant. Each whole warrant entitles the holder thereof to purchase an additional common share of the Company at a price of \$0.25 per common share up to January 27, 2024.

In connection with the private placements, the Company paid cash finders' fees of \$281,130 and issued 1,141,834 share purchase warrants entitling the holder thereof to purchase a common share of the Company at \$0.35 per common share up to December 23, 2022. The Company incurred other cash issue costs such as legal fees and filing fees of \$70,102.

LIQUIDITY AND CAPITAL RESOURCES

As at May 31, 2022, the Company's cash balance was \$5,545,720 with working capital of \$3,848,346.

The Company's operations consumed \$643,488 of cash, before working capital items, during the six months ended May 31, 2022 (2021: \$372,907) with an additional \$1,857,903 (2021: \$951,028) utilized on mineral property deferred exploration and acquisition expenditures and the purchase of property and equipment. The cash requirement for the six months ended May 31, 2022 was fulfilled from \$6,341,690 from the issuance of shares, net of issuance costs, and \$141,223 of government assistance.

The Company's aggregate operating, investing and financing activities during the six months ended May 31, 2022 resulted in a net increase in its cash balance from \$1,618,223 at November 30, 2021 to \$5,545,720 at May 31, 2022. The Company's working capital increased by \$2,544,470 correspondingly during the period and stood at \$3,848,346. at May 31, 2022. The Company has accumulated losses since inception of \$24,164,560.

As at May 31, 2022, the liabilities include trade payables, due to related parties and the CEBA loan for \$120,000.

The Company does not have any commitments for material capital expenditures over the near term or long term other than a \$10,000 annual payment to the vendors of the Quinlan Property, the \$10,000 annual payment to the vendors of the Mann Property and the \$340,000 remaining on option agreements to acquire certain licenses in Newfoundland. The Company is committed to incurring flow-through exploration expenditures by December 31, 2022.

The Company has not put into commercial production any of its mineral properties and as such has no operating revenues or cash flows. Accordingly, the Company is dependent on the equity markets as its sole source of operating working capital, and the Company's capital resources are largely determined by the strength of the junior resource capital markets and by the status of the Company's projects in relation to these markets, and its ability to compete for investor support of its projects. Since the Company will likely not have cash flows from operations over the next year, it will have to continue to rely upon equity and debt financing during such period. There can be no assurance that financing, whether debt or equity, will always be available to the Company in the amount required at any particular time or for any particular period or, if available, that it can be obtained on terms satisfactory to it.

GOING CONCERN

The condensed interim consolidated financial statements have been prepared on a going concern basis, which assumes that the Company will be able to meet its obligations and continue its operations for the foreseeable future. Realization values may be substantially different from carrying values as shown and these financial statements do not give effect to adjustments that would be necessary to the carrying values and classification of assets and liabilities should the Company be unable to continue as a going concern. Such adjustments could be material.

The business of mining and exploring for minerals involves a high degree of risk and there can be no assurance that current operations, including exploration programs, will result in profitable mining operations. The recoverability of the carrying value of exploration and development properties and the Company's continued existence is dependent upon the preservation of its interest in the underlying properties, the discovery of economically recoverable reserves, the achievement of profitable operations, the ability of the Company to raise additional financing, if necessary, or alternatively upon the Company's ability to dispose of its interests on an advantageous basis. Changes in future conditions could require material write-downs of the carrying values.

At May 31, 2022, the Company had not yet achieved profitable operations, had an accumulated deficit of \$24,164,560 since inception and expects to incur further losses in the development of its business. Although the Company has been successful in the past in obtaining financing, there is no assurance that it will be able to obtain adequate financing in the future or that such financing will be on terms advantageous to the Company. At May 31, 2022 the Company had working capital of \$3,848,346, giving the Company the ability to meet current obligations.

The Company's business may be affected by changes in political and market conditions, such as interest rates, availability of credit, inflation rates, changes in laws, and national and international circumstances. Recent geopolitical events, including, the outbreaks of the coronavirus (COVID-19) pandemic, relations between NATO and Russian Federation regarding the situation in Ukraine, and potential economic global challenges such as the risk of the higher inflation and energy crises, may create further uncertainty and risk with respect to the prospects of the Company's business.

TRANSACTIONS WITH RELATED PARTIES

During the three and six months ended May 31, 2022 and 2021, the Company incurred the following expenditures charged by directors and officers of the Company and/or companies they owned or were significant shareholders of:

	Three months ended May 31,		Six months ended May 31,	
	2022	2021	2022	2021
	\$	\$	\$	\$
Administration and management fees ⁽¹⁾⁽⁴⁾	70,000	46,667	155,000	91,667
Consulting fees ⁽²⁾	18,750	-	37,500	-
Non-executive directors fees	36,000	18,000	66,000	31,500
Mineral property expenditures Geological consulting, salaries, wages				
and benefits ⁽³⁾⁽⁴⁾	100,000	36,333	140,000	70,833
Metallurgical consulting ⁽⁵⁾	27,750	64,250	55,000	86,750
Share-based payments – options	-	-	1,069,921	-
	252,500	165,250	1,523,921	280,750

- (1) Includes salary earned by the CEO, Greg Andrews. The business purpose of the transactions was to compensate Mr. Andrews for administration and management services provided. The Company has an employment contract with Mr. Andrews that includes a termination clause of twelve months compensation and a change of control provision calling for twenty-four months compensation.
- (2) Includes fees billed by Leo Power, Chairman and Director. The consulting fees were for additional services outside of the scope of non-executive directors fees.
- (3) Includes salary earned by the VP of Exploration, Dr. Randy Miller. The business purpose of the transactions was to compensate Dr. Randy Miller for managing the mineral properties. The Company has an employment agreement with Dr. Miller that includes a termination clause of twelve months compensation and a change of control provision calling for eighteen months compensation.
- (4) Includes the compensation to the COO, Todd Burlingame. The business purposes of the transactions was to compensate Mr. Burlingame for administration and management services provided, with a portion applied to mineral property expenditures and a portion to management fees. The Company has a consulting agreement with Mr. Burlingame that includes a termination notice period of six months and, if terminated on a change of control, a lump sum payment of twelve months compensation.
- (5) Includes fees billed by the VP of Metallurgy, Dr. David Dreisinger. The business purpose of the transactions was to compensate Dr. David Dreisinger for assisting with metallurgical work relating to the Company's REE properties. The Company has a consulting agreement with Dr. David Dreisinger. The agreement includes a termination notice period of 180 days.

At May 31, 2022, due to related parties of \$9,830 (November 30, 2021: \$153,825) included amounts owing to directors and officers of the Company and/or companies they control or of which they were significant shareholders. The amounts owing include amounts related to expenditures charged to the Company and for reimbursements of expenditures paid for on behalf of the Company. The amounts owing are unsecured, non-interest bearing and due on demand. The amounts have been recorded at their exchange amount, being the amount agreed to by the parties.

Key management includes the CEO, COO, VP of Metallurgy, VP of Exploration and the directors of the Company. The compensation paid or payable to key management for services during the three and six months ended May 31, 2022 and 2021 is as follows:

	Three months ended May 31,		Six months ended May 31,	
	2022	2021	2022	2021
	\$	\$	\$	\$
Short-term benefits	252,500	165,250	454,000	280,750
Share-based payments – options	-	-	1,069,921	-
	252,500	165,250	1,523,921	280,750

FINANCIAL INSTRUMENTS

Designation of Financial Instruments

The Company's financial instruments consist of cash, trade payable, due to related parties and CEBA loan. The Company's cash, trade payable, due to related parties and CEBA loan are measured at amortized cost.

Discussions of risks associated with financial assets and liabilities are detailed below:

Credit Risk

Credit risk arises from cash held with banks and financial institutions. The maximum exposure to credit risk is equal to the carrying value of the financial assets. The Company's cash is held with a large Canadian bank.

Commodity Price Risk

The Company's ability to raise capital to fund exploration or development activities is subject to risks associated with fluctuations in the market price of minerals under exploration.

Liquidity Risk

Liquidity risk is the risk that the Company will not have sufficient funds to meet its financial obligations when they are due. The Company manages liquidity risk by maintaining sufficient cash and cash equivalent balances to enable settlement of transactions on the due date. Management monitors the Company's contractual obligations and other expenses to ensure adequate liquidity is maintained. Refer to the going concern note for additional disclosure. The Company had working capital as follows:

	May 31,	November 30,
	2022	2021
	\$	\$
Current assets	5,834,395	1,986,856
Current liabilities	(1,986,049)	(682,980)
Working capital	3,848,346	1,303,876

Market Risk

Market risk is the risk that the fair value or future cash flows of a financial instrument will fluctuate because of changes in market prices. Market risk comprises three types of risk: currency risk, interest rate risk and price risk.

a) Currency Risk

As at May 31, 2022, substantially all of the Company's cash was held in Canadian dollars, the Company's functional currency. The Company has no operations in foreign jurisdictions outside of Canada at this time and as such has no currency risk associated with its operations. The Company has had nominal amounts of payables in US dollars.

b) Interest Rate Risk

As at May 31, 2022, the Company had a CEBA loan bearing interest at a fixed rate of 5% per annum. As the Company had no variable rate interest bearing financial instruments, the Company is not exposed to interest rate risk.

c) Price Risk

Price risk is the risk that the fair value of a financial instrument will fluctuate because of changes in market prices. The Company has no financial instruments subject to price risk.

OUTSTANDING SHARE CAPITAL

Authorized: Unlimited number of common shares

Issued and outstanding: 414,437,014 common shares as at August 2, 2022.

Options and warrants outstanding as at August 2, 2022:

Security	Number	Exercise Price	Expiry Date
Stock Options	7,300,000	\$0.08	February 7, 2023
Stock Options	11,800,000	\$0.08	November 17, 2025
Stock Options	8,930,000	\$0.20	August 18, 2026
Stock Options	11,550,000	\$0.20	February 2, 2027
TOTAL	39,580,000		
Security	Number	Exercise Price	Expiry Date
Share Purchase Warrants	1,141,834	\$0.35	December 22, 2022
Share Purchase Warrants	3,140,988	\$0.07	July 5, 2023
Share Purchase Warrants	3,711,113	\$0.25	December 22, 2023
Share Purchase Warrants	5,495,777	\$0.25	January 27, 2024
Share Purchase Warrants	8,727,625	\$0.05	June 17, 2024
Share Purchase Warrants	30,000,000	\$0.05	November 12, 2025
TOTAL	52,217,337		

DISCLOSURE CONTROLS AND PROCEDURES

In connection with National Instrument 52-109 (Certificate of Disclosure in Issuer's Annual and Interim Filings) ("NI 52-109"), the Chief Executive Officer and Chief Financial Officer of the Company have filed a Venture Issuer Basic Certificate with respect to the financial information contained in the consolidated financial statements for the six months ended May 31, 2022 and this accompanying MD&A (together, the "Interim Filings").

In contrast to the full certificate under NI 52-109, the Venture Issuer Basic Certificate does not include representations relating to the establishment and maintenance of disclosure controls and procedures and internal control over financial reporting, as defined in NI 52-109. For further information the reader should refer to the Venture Issuer Basic Certificates filed by the Company with the Interim Filings on SEDAR at www.sedar.com.

RISKS AND UNCERTAINTIES

The exploration and development of mineral deposits involves significant risks which even a combination of careful evaluation, experience and knowledge may not be successful in overcoming. Few mineral properties which are explored ultimately develop into producing mines. There has been no commercial production of minerals on properties held by the Company to date and there is a high degree of risk that commercial production of minerals will not be achieved.

Locating mineral deposits depends on a number of factors, not the least of which is the technical skill of the exploration personnel involved. The mining industry is intensely competitive. The commercial viability of a mineral deposit depends on a number of factors including the particular attributes of the deposits (principally size and grade), proximity to infrastructure, the impact of mine development on the environment, environmental regulations imposed by various levels of government and the competitive nature of the industry which causes mineral prices to

fluctuate substantially over short periods of time. There can be no assurance that the minerals can be marketed profitably or in such a manner as to provide an adequate return on invested capital.

The operations of the Company are subject to all of the risks normally associated with the operation and development of mineral properties and the development of a mine, including encountering unexpected formations or pressures, caving, flooding, fires and other hazards, all of which could result in personal injuries, loss of life and damage to property of the Company and others. In accordance with customary industry practice, the Company is not fully insured against all of these risks, nor are all such risks insurable.

The operations of the Company's properties will be subject to various laws and regulations relating to the environment, prospecting, development, production, waste disposal and other matters. Amendments to current laws and regulations governing activities related to the Company's mineral properties may have material adverse impact on operations.

The Company will need additional funding to complete its long term objectives. The ability of the Company to raise such financing in the future will depend on the prevailing market conditions, competition with other strategic metals exploration stage companies, as well as the business performance of the Company. There can be no assurances that the Company will be successful in its efforts to raise additional financing on terms satisfactory to the Company. If adequate funds are not available or not available on acceptable terms, the Company may not be able to take advantage of opportunities, to develop new projects or to otherwise respond to competitive pressures.

The Company's working capital and liquidity fluctuate in proportion to its ongoing equity financing activities. The Company requires a certain amount of liquid capital in order to sustain its operations and in order to meet various obligations as specified under its resource property acquisition agreements. Should the Company fail to obtain future equity financing due to reasons as described above, it will not be able to meet these obligations and may lose its interests in the properties covered by the agreements. Further, should the Company be unable to obtain sufficient equity financing for working capital, it may be unable to meet its ongoing operational commitments.

All industries, including the mining industry, are subject to legal claims, with and without merit. The Company may become involved in legal disputes in the future. Defense and settlement costs can be substantial, even with respect to claims that have no merit. Due to the inherent uncertainty of the litigation process, there can be no assurance that the solution of any particular legal proceeding will not have a material adverse effect on the Company's financial position or results of operations.

All of the Company's mineral properties are in the exploration stage. Exploration and development of natural resources involve substantial expenditures and a high degree of risk. Few properties that are explored are ultimately developed into producing properties. Accordingly, the Company has no material revenue, writes off its mineral properties from time to time, and operates at a loss. Continued operations are dependent upon ongoing equity financing activities.

OTHER INFORMATION

Additional information related to the Company is available for viewing on SEDAR at www.sedar.com and at the Company's website at http://www.searchminerals.ca.

QUALIFIED PERSONS:

Dr. David Dreisinger, Ph.D., P.Eng., is the Company's Vice President, Metallurgy and Qualified Person for the purposes of NI 43-101. Dr. Dreisinger has reviewed and approved the technical disclosure contained herein as applicable.

Dr. Randy Miller, Ph.D., P.Geo, is the Company's Vice President, Exploration, and Qualified Person (as defined by National Instrument 43-101) who has supervised the preparation of and approved the geological technical information reported herein as applicable. The company will endeavour to meet high standards of integrity, transparency, and consistency in reporting technical content, including geological and assay (e.g., REE) data.